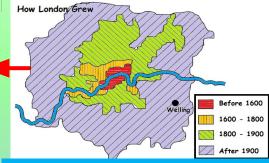
What is Geography? Geography is the study of the Earth's landscapes, people, places and environments. It is quite the study of the world.

# Autumn 1 - A World to <u>investigate</u>

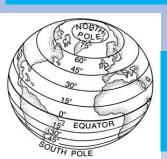
The UK consists of 4 The UK countries, England, Scotland, Wales and Northern Ireland.



London is capital of the UK. It is the largest city in the UK/ The population is over 8 million.

Where is the UK?

An island that is part of the continent of Europe.



LA TITUDE

ines Around the earth! (Horizontally)



Physical map of the UK

#### Human Geography

The study of things that are made by people E.g.: cities, roads, shops

#### Environmental Geography

The study of the interaction between the physical and Human environment.

### Physical Geography

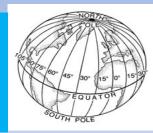
The study of things that are made by nature. E.g.: plants, volcanoes, seas, rivers.



Cities in the UK

## NGITUDE

Lines Over the top of the earth! (vertically)



# **KEY WORDS:**

# WORDS & SKILLS TO REACH A HIGHER LEVEL:

- Compass
- Equator
- Europe
- · Graph
- Grid references
- Human Geography
- Key
- Latitude (0° Horizontal)
- Longitude (0° vertical)
- · Map
- Physical Geography
- · Relief
- Rural
- Scale
- Symbols
- United Kingdom
- Urban
- World

- Therefore...
- For example...
- If however...
- One reason for this was...
- If we look at the graph, we can see...
- The figures (numbers) on the table show...
- As the result of ...
- Assess" = explain each idea and say how important it is.
- Evaluate" means explain strengths & weaknesses then sum up.
  Needs a conclusion.